

Figure 1 – Map of the premises authorised under this licence

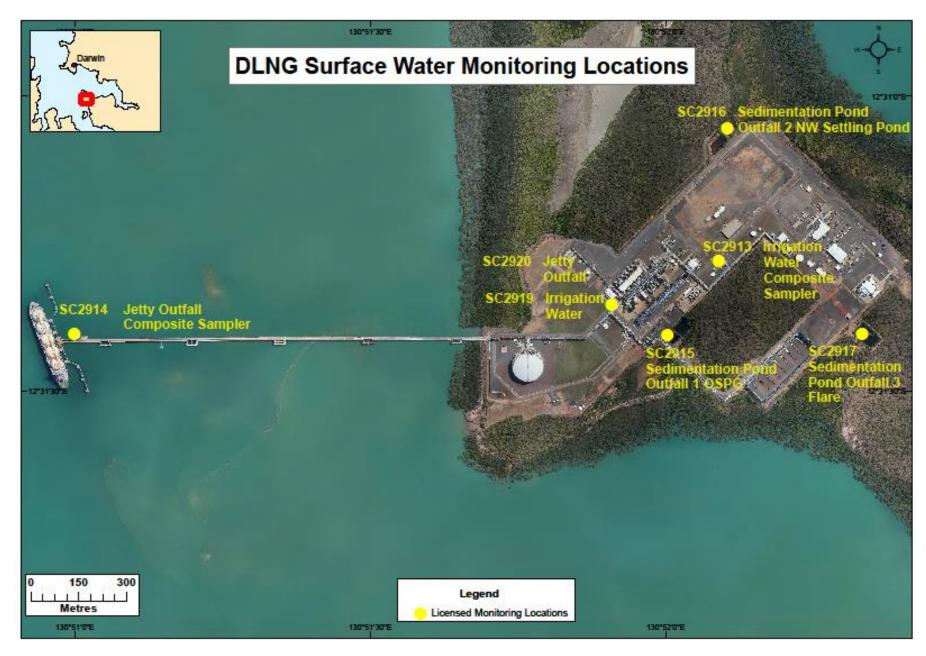


Figure 2 – Map of authorised wastewater discharge points at DLNG

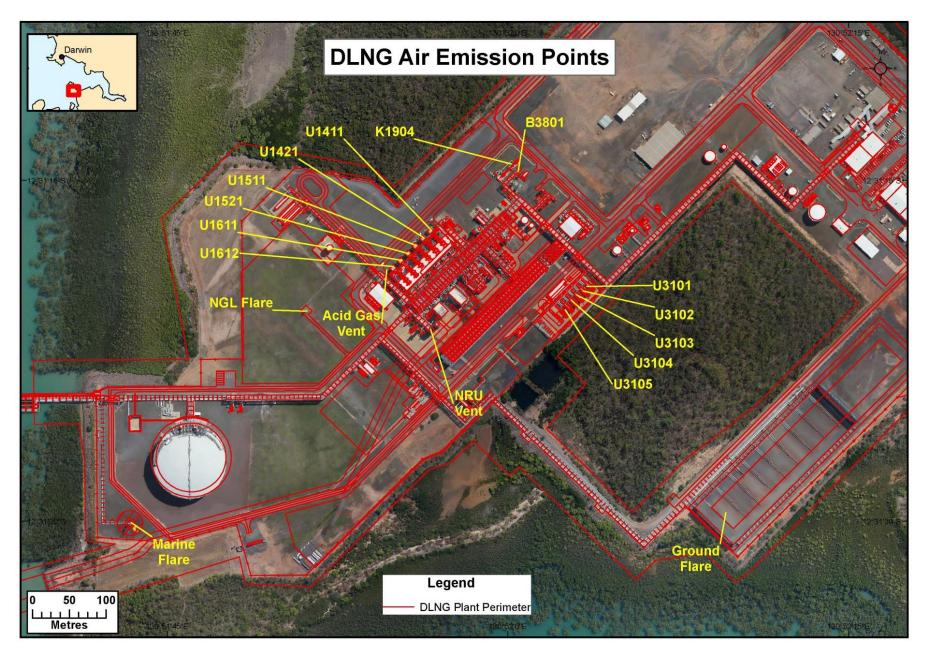


Figure 3 – Map of authorised air emission points at DLNG

## **APPENDIX A – DLNG ENVIRONMENT PROTECTION LICENCE FIGURES**

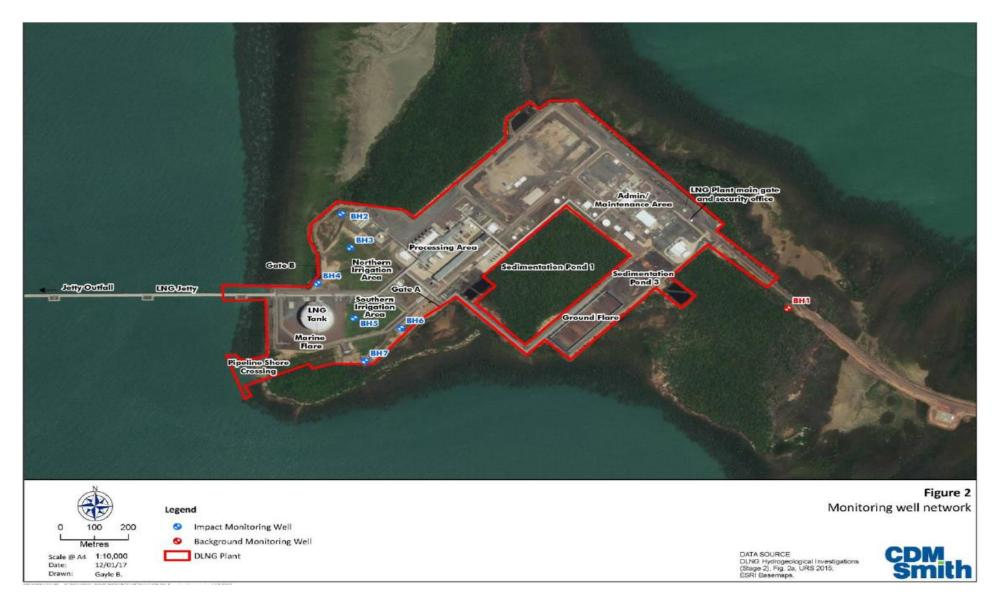


Figure 4 – Map of groundwater monitoring bores